

US008187182B2

# (12) United States Patent

# Kahn et al.

#### (54) SENSOR FUSION FOR ACTIVITY IDENTIFICATION

- (75) Inventors: Philippe Kahn, Aptos, CA (US);
  Arthur Kinsolving, Santa Cruz, CA (US); Mark Andrew Christensen, Santa Cruz, CA (US); Brian Y Lee, Aptos, CA (US); David Vogel, Santa Cruz, CA (US)
- (73) Assignee: **DP Technologies, Inc.**, Scotts Valley, CA (US)
- (\*) Notice: Subject to any disclaimer, the term of this patent is extended or adjusted under 35 U.S.C. 154(b) by 943 days.
- (21) Appl. No.: 12/202,206
- (22) Filed: Aug. 29, 2008

#### (65) Prior Publication Data

US 2010/0056872 A1 Mar. 4, 2010

- (51) **Int. Cl.**
- *A61B 5/00* (2006.01)
- (52) **U.S. Cl.** ..... 600/300; 482/1; 482/8; 482/9; 482/901

#### (56) **References Cited**

#### U.S. PATENT DOCUMENTS

4,285,041 A	8/1981	Smith
4,571,680 A	2/1986	Wu
4,578,769 A	3/1986	Frederick
5,446,725 A	8/1995	Ishiwatari
5,446,775 A	8/1995	Wright et al.
5,583,776 A	12/1996	Levi et al.

# (10) Patent No.: US 8,187,182 B2

# (45) **Date of Patent:** May 29, 2012

5,593,431	Α	1/1997	Sheldon
5,654,619	Α	8/1997	Iwashita
5,778,882	Α	7/1998	Raymond et al.
5,955,667	Α	9/1999	Fyfe
5,976,083		11/1999	Richardson et al.
6,013,007	Α	1/2000	Root et al.
6,122,595	Α	9/2000	Varley et al.
6,135,951	Α	10/2000	Richardson et al.
6,145,389	Α	11/2000	Ebeling et al.
6,246,321	B1	6/2001	Rechsteiner et al.
6,282,496	B1	8/2001	Chowdhary
6,369,794	B1	4/2002	Sakurai et al.
6,428,490	B1	8/2002	Kramer et al.

(Continued)

# FOREIGN PATENT DOCUMENTS

WO WO 2001/088477 11/2001

## OTHER PUBLICATIONS

Bourzac, Katherine "Wearable Health Reports," Technology Review, Feb. 28, 2006, <<u>http://www.techreview.com/printer\_friendly\_ar-</u> ticle\_aspx?id+16431>, Mar. 22, 2007, 3 pages.

#### (Continued)

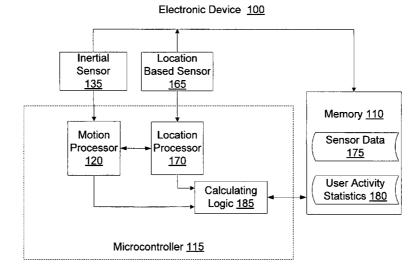
Primary Examiner — Glenn Richman

(74) Attorney, Agent, or Firm — Blakely, Sokoloff, Taylor & Zafman LLP; Judith A. Szepesi

## (57) **ABSTRACT**

A mobile device monitors accelerations using one or more inertial sensors. A user activity is identified based on the accelerations. A first estimation is made of a user activity statistic associated with the user activity based on the accelerations. Location information is obtained by one or more location based sensors. A second estimation is made of the user activity statistic based on the location information. The user activity statistic is calculated based on the first estimation and the second estimation.

#### 38 Claims, 11 Drawing Sheets



# U.S. PATENT DOCUMENTS

	0.8.	PATENT	DOCUMENTS
6,493,652	B1	12/2002	Ohlenbusch et al.
6,496,695	B1	12/2002	Kouji et al.
6,513,381	B2	2/2003	Fyfe et al.
	B1	2/2003	Soehren et al.
6,532,419		3/2003	Begin et al.
6,539,336		3/2003	Vock et al.
6,611,789		8/2003	Darley
6,672,991	B2	1/2004	O'Malley
6,685,480		2/2004	Nishimoto et al.
6,700,499		3/2004	Kubo et al.
6,786,877		9/2004	Foxlin
6,790,178		9/2004	Mault et al.
6,813,582	B2	11/2004	Levi et al.
6,823,036		11/2004	Chen
6,826,477		11/2004	Ladetto et al.
6,836,744	B1	12/2004	Asphahani et al.
6,881,191	B2	4/2005	Oakley et al.
6,885,971	B2	4/2005	Vock et al.
6,898,550	B1	5/2005	Blackadar et al.
6,928,382	B2	8/2005	Hong et al.
6,941,239	B2	9/2005	Unuma et al.
6,959,259		10/2005	Vock et al.
6,975,959		12/2005	Dietrich et al.
7,010,332	B1	3/2006	Irvin et al.
7,020,487	B2	3/2006	Kimata
7,054,784	B2	5/2006	Flentov et al.
7,057,551	B1	6/2006	Vogt
7,072,789	B2	7/2006	Vock et al.
7,092,846		8/2006	Vock et al.
7,148,797		12/2006	Albert
7,155,507	B2	12/2006	Hirano et al.
7,158,912	B2	1/2007	Vock et al.
7,169,084	B2	1/2007	Tsuji
7,171,331	B2	1/2007	Vock et al.
7,173,604	B2	2/2007	Marvit et al.
7,177,684	B1	2/2007	Kroll et al.
7,200,517	B2	4/2007	Darley et al.
7,212,943	B2	5/2007	Aoshima et al.
7,220,220		5/2007	Stubbs et al.
7,254,516	B2	8/2007	Case et al.
7,297,088		11/2007	Tsuji
7,328,611	B2	2/2008	Klees et al.
7,334,472	B2	2/2008	Seo et al.
7,353,112	B2	4/2008	Choi et al.
7,387,611	B2	6/2008	Inoue et al.
7,397,357	B2	7/2008	Krumm et al.
7,428,471	B2	9/2008	Darley et al.
7,451,056	B2	11/2008	Flentov et al.
7,457,719 7,467,060		11/2008 12/2008	Kahn et al. Kulach et al.
7,512,515	B2 B2	3/2009	Vock et al.
7,526,402	B2 B2	4/2009	Tenanhaus et al.
7,608,050	B2	10/2009	Shugg
7,617,071	B2	11/2009	Darley et al.
7,640,134		12/2009	Park et al.
7,640,804	B2	1/2010	Daumer et al.
7,647,196	B2	1/2010	Kahn et al.
7,653,508	BI	1/2010	Kahn et al.
7,752,011	B2	7/2010	Niva et al.
7,753,861	BĨ	7/2010	Kahn et al.
7,774,156	B2	8/2010	Niva et al.
7,857,772	B2	12/2010	Bouvier et al.
7,881,902	B1	2/2011	Kahn et al.
7,889,085	B2 *	2/2011	Downey et al 340/573.1
7,892,080	B1	2/2011	Dahl
7,962,312	B2	6/2011	Darley et al.
7,987,070	B2	7/2011	Kahn et al.
2002/0023654	A1	2/2002	Webb
2002/0027164	A1	3/2002	Mault et al.
2002/0089425	A1	7/2002	Kubo et al.
2002/0109600	Al	8/2002	Mault et al.
2002/0118121	Al	8/2002	Lehrman et al.
2002/0142887	Al	10/2002	O'Malley
2002/0151810	Al	10/2002	Wong et al.
2003/0018430	Al	1/2003	Ladetto et al.
2003/0048218	Al	3/2003	Milnes et al. Kramer et al
2003/0083596	Al	5/2003	Kramer et al.
2003/0093187	A1	5/2003	Walker et al.

2003/0109258 A1	6/2003	Mantyjarvi et al.
2003/0139692 A1	7/2003	Barrey et al.
2003/0149526 A1	8/2003	Zhou et al.
2004/0219910 A1	11/2004	Beckers
2004/0215516 AI	11/2004	Vock et al.
2004/0236500 A1	11/2004	Choi et al.
2005/0033200 A1	2/2005	Soehren et al.
2005/0079873 A1	4/2005	Caspi et al.
2005/0107944 A1	5/2005	Hovestadt et al.
2005/0131736 A1	6/2005	Nelson et al.
2005/0202934 A1	9/2005	Olrik et al.
2005/0202994 AI	10/2005	Wulff et al.
	10/2005	Tsuji
2005/0232404 A1	10/2005	Gaskill
2005/0238132 A1	10/2005	Tsuji
2005/0240375 A1	10/2005	Sugai
2005/0248718 A1	11/2005	Howell et al.
2006/0020177 A1	1/2006	Seo et al.
2006/0063980 A1	3/2006	Hwang et al.
2006/0064276 A1	3/2006	
		Ren et al.
2006/0080551 A1	4/2006	Mantyjarvi et al.
2006/0100546 A1	5/2006	Silk
2006/0136173 A1	6/2006	Case, Jr. et al.
2006/0161377 A1	7/2006	Rakkola et al.
2006/0167387 A1	7/2006	Buchholz et al.
2006/0206258 A1	9/2006	Brooks
2006/0223547 A1	10/2006	Chin et al.
2006/0259268 A1	11/2006	Vock et al.
2006/0239208 A1 2006/0284979 A1	12/2006	Clarkson
	12/2006	
		Daumer et al.
2007/0037605 A1	2/2007	Logan et al.
2007/0038364 A1	2/2007	Lee et al.
2007/0061105 A1	3/2007	Darley et al.
2007/0063850 A1	3/2007	Devaul et al.
2007/0067094 A1	3/2007	Park et al.
2007/0073482 A1	3/2007	Churchill et al.
2007/0082789 A1	4/2007	Nissila et al.
2007/0125852 A1	6/2007	Rosenberg
2007/0130582 A1	6/2007	Chang et al.
2007/0142715 A1	6/2007	Banet et al.
2007/0208531 A1	9/2007	Darley et al.
2007/0208331 A1 2007/0213126 A1	9/2007	Deutsch et al.
2007/0250261 A1	10/2007	Soehren
2007/0260418 A1	11/2007	Ladetto et al.
2007/0260482 A1	11/2007	Nurmela et al.
2008/0140338 A1	6/2008	No et al.
2008/0165737 A1	7/2008	Uppala
2008/0171918 A1	7/2008	Teller et al.
2008/0231713 A1	9/2008	Florea et al.
2008/0311929 A1	12/2008	Carro et al.
2009/0043531 A1	2/2009	Kahn et al.
2009/0047645 A1	2/2009	Dibenedetto et al.
2009/0047045 A1 2009/0082994 A1	3/2009	Schuler et al.
2009/0213002 A1	8/2009	Rani et al.
2009/0216704 A1	8/2009	Zheng et al.
2009/0234614 A1	9/2009	Kahn et al.
2009/0319221 A1	12/2009	Kahn et al.
2010/0056872 A1	3/2010	Kahn et al.
2010/0057398 A1	3/2010	Darley et al.
		-

## OTHER PUBLICATIONS

Cheng, et al, "Periodic Human Motion Description for Sports Video Databases," Proceedings of the Pattern Recognition, 2004, 5 pages. Dao, Ricardo, "Inclination Sensing with Thermal Accelerometers", MEMSIC, May 2002, 3 pages.

Jones, L, et al, "Wireless Physiological Sensor System for Ambulatory Use," <a href="http://ieeexplore.ieee.org/xpl/freeabs\_all.jsp?tp="http://ieeexplore.ieee.org/xpl/freeabs\_all.jsp?tp="http://ieeexplore.ieee.org/xpl/freeabs\_all.jsp?tp="http://ieeexplore.ieee.org/xpl/freeabs\_all.jsp?tp="http://ieeexplore.ieee.org/xpl/freeabs\_all.jsp?tp="http://ieeexplore.ieee.org/xpl/freeabs\_all.jsp?tp="http://ieeexplore.ieee.org/xpl/freeabs\_all.jsp?tp="http://ieeexplore.ieee.org/xpl/freeabs\_all.jsp?tp="http://ieeexplore.ieee.org/xpl/freeabs\_all.jsp?tp="http://ieeexplore.ieee.org/xpl/freeabs\_all.jsp?tp="http://ieeexplore.ieee.org/xpl/freeabs\_all.jsp?tp="http://ieeexplore.ieee.org/xpl/freeabs\_all.jsp?tp="http://ieeexplore.ieee.org/xpl/freeabs\_all.jsp?tp="http://ieeexplore.ieee.org/xpl/freeabs\_all.jsp?tp="http://ieeexplore.ieee.org/xpl/freeabs\_all.jsp?tp="http://ieeexplore.ieee.org/xpl/freeabs\_all.jsp?tp="http://ieeexplore.ieee.org/xpl/freeabs\_all.jsp?tp="http://ieeexplore.ieeexpl

Lee, Seon-Woo, et al., "Recognition of Walking Behaviors for Pedestrian Navigation," ATR Media Integration & Communications Research Laboratories, Kyoto, Japan, 4 pages.

Margaria, Rodolfo, "Biomechanics and Energetics of Muscular Exercise", Chapter 3, pp. 105-125, Oxford: Clarendon Press 1976. Mizell, David, "Using Gravity to Estimate Accelerometer Orientation", Seventh IEEE International Symposium on Wearable Computers, 2003, 2 pages. Ormoneit, D., et al (2000). Learning and tracking of cyclic human motion. Proceedings of NIPS 2000 (Neural Information Processing Systems), Denver, CO, pp. 894-900.

Weinberg, Harvey, "MEMS Motion Sensors Boost Handset Reliability" Jun. 2006, <a href="http://www.mwrf.com/Articles/Print.cfm?ArticleID=12740">http://www.mwrf.com/Articles/Print. cfm?ArticleID=12740</a>, Feb. 21, 2007, 3 pages.

Anderson, Ian, et al, "Shakra: Tracking and Sharing Daily Activity Levels with Unaugmented Mobile Phones," Mobile Netw Appl, Aug. 3, 2007, pp. 185-199.

Aylward, Ryan, et al, "Sensemble: A Wireless, Compact, Multi-User Sensor System for Interactive Dance," International Conference on New Interfaces for Musical Expression (NIME06), Jun. 4-8, 2006, pp. 134-139.

Baca, Arnold, et al, "Rapid Feedback Systems for Elite Sports Training," IEEE Pervasive Computing, Oct.-Dec. 2006, pp. 70-76.

Bakhru, Kesh, "A Seamless Tracking Solution for Indoor and Outdoor Position Location," IEEE 16th International Symposium on Personal, Indoor, and Mobile Radio Communications, 2005, pp. 2029-2033.

Bliley, Kara E, et al, "A Miniaturized Low Power Personal Motion Analysis Logger Utilizing MEMS Accelerometers and Low Power Microcontroller," IEEE EMBS Special Topic Conference on Microtechnologies in Medicine and Biology, May 12-15, 2005, pp. 92-93.

Fang, Lei, et al, "Design of a Wireless Assisted Pedestrian Dead Reckoning System—The NavMote Experience," IEEE Transactions on Instrumentation and Measurement, vol. 54, No. 6, Dec. 2005, pp. 2342-2358.

Healey, Jennifer, et al, "Wearable Wellness Monitoring Using ECG and Accelerometer Data," IEEE Int. Symposium on Wearable Computers (ISWC'05), 2005, 2 pages.

Hemmes, Jeffrey, et al, "Lessons Learned Building TeamTrak: An Urban/Outdoor Mobile Testbed," 2007 IEEE Int. Conf. on Wireless Algorithms, Aug. 1-3, 2007, pp. 219-224.

Jovanov, Emil, et al, "A Wireless Body Area Network of Intelligent Motion Sensors for Computer Assisted Physical Rehabilitation," Journal of NeuroEngineering and Rehabilitation, Mar. 2005, 10 pages.

Kalpaxis, Alex, "Wireless Temporal-Spatial Human Mobility Analysis Using Real-Time Three Dimensional Acceleration Data," IEEE Intl. Multi-Conf. on Computing in Global IT (ICCGI'07), 2007, 7 pages.

Milenkovic, Milena, et al, "An Accelerometer-Based Physical Rehabilitation System," IEEE SouthEastern Symposium on System Theory, 2002, pp. 57-60.

Otto, Chris, et al, "System Architecture of a Wireless Body Area Sensor Network for Ubiquitous Health Monitoring," Journal of Mobile Multimedia, vol. 1, No. 4, 2006, pp. 307-326.

Park, Chulsung, et al, "Eco: An Ultra-Compact Low-Power Wireless Sensor Node for Real-Time Motion Monitoring," IEEE Int. Symp. on Information Processing in Sensor Networks, 2005, pp. 398-403.

Shen, Chien-Lung, et al, "Wearable Band Using a Fabric-Based Sensor for Exercise ECG Monitoring," IEEE Int. Symp. on Wearable Computers, 2006, 2 pages.

Tapia, Emmanuel Munguia, et al, "Real-Time Recognition of Physical Activities and Their Intensities Using Wireless Accelerometers and a Heart Rate Monitor," IEEE Cont. on Wearable Computers, Oct. 2007, 4 pages.

Wixted, Andrew J, et al, "Measurement of Energy Expenditure in Elite Athletes Using MEMS-Based Triaxial Accelerometers," IEEE Sensors Journal, vol. 7, No. 4, Apr. 2007, pp. 481-488.

Wu, Winston H, et al, "Context-Aware Sensing of Physiological Signals," IEEE Int. Conf. on Engineering for Medicine and Biology, Aug. 23-26, 2007, pp. 5271-5275.

International Search Report and Written Opinion, PCT/US/09/ 55558, mailed Oct. 22, 2009, 11 pages.

Yoo, Chang-Sun, et al, "Low Cost GPS/INS Sensor Fusion System for UAV Navigation," IEEE, 2003, 9 pages.

Weckesser, P, et al, "Multiple Sensorprocessing for High-Precision Navigation and Environmental Modeling with a Mobile Robot," IEEE, 1995, pp. 453-458.

"Sensor Fusion," www.u-dynamics.com, 2 pages.

Wang, Shu, et al, "Location Based Services for Mobiles: Technologies and Standards, LG Electronics MobileComm," IEEE ICC 2008, Beijing, pp. 1-66 (part 1 of 3).

Wang, Shu, et al, "Location Based Services for Mobiles: Technologies and Standards, LG Electronics MobileComm," IEEE ICC 2008, Beijing, pp. 67-92 (part 2 of 3).

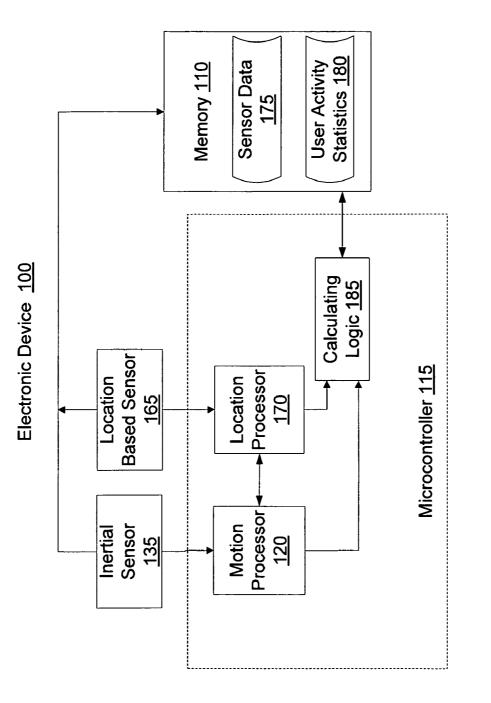
Wang, Shu, et al, "Location Based Services for Mobiles: Technologies and Standards, LG Electronics MobileComm," IEEE ICC 2008, Beijing, pp. 93-123 (part 3 of 3).

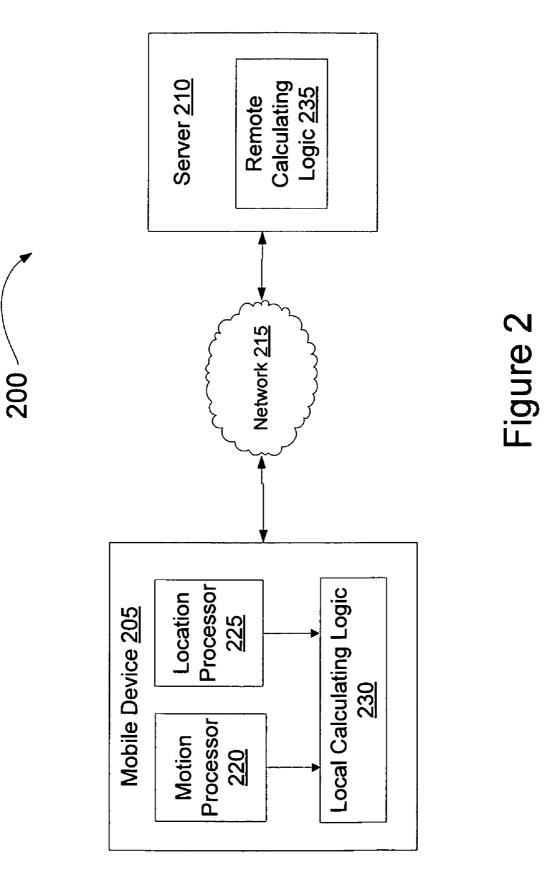
Ang, Wei Tech, et al, "Zero Phase Filtering for Active Compensation of Periodic Physiological Motion," Proc 1st IEEE / RAS-EMBS International Conference on Biomedical Robotics and Biomechatronics, Feb. 20-22, 2006, pp. 182-187.

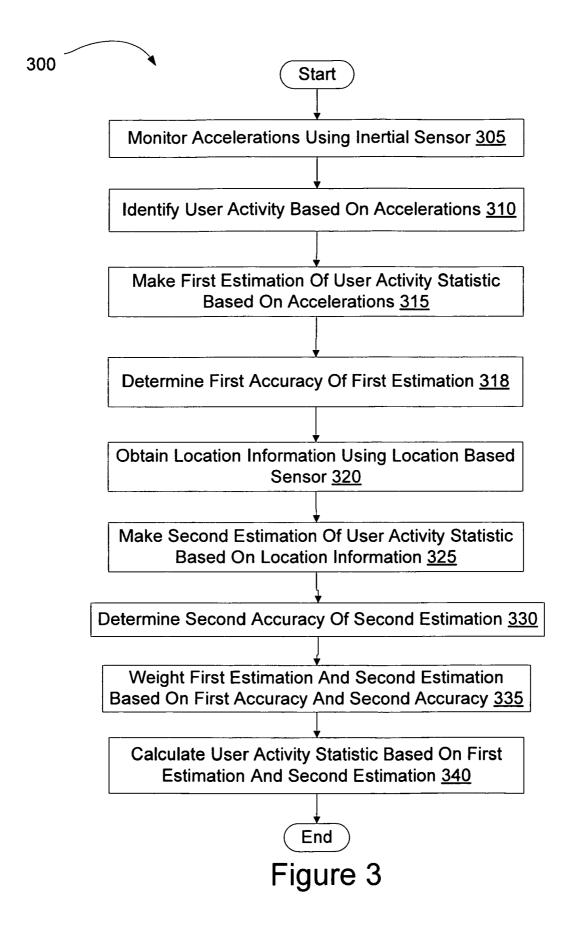
"Sensor Fusion," <www.u-dynamics.com>, accessed Aug. 29, 2008, 2 pages.

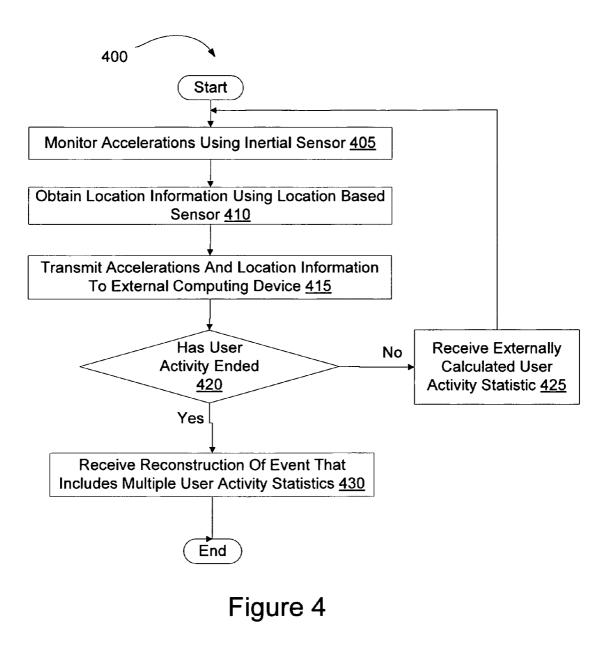
\* cited by examiner

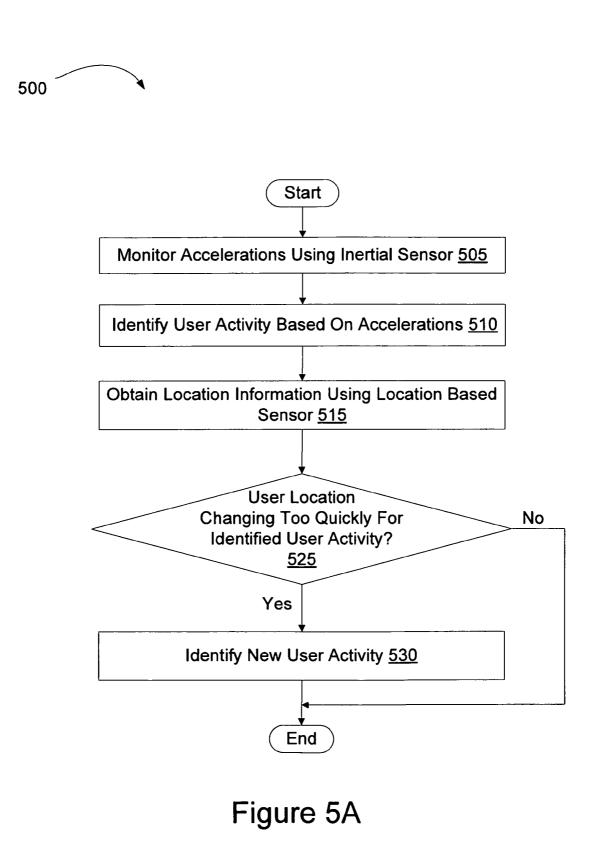
Figure 1

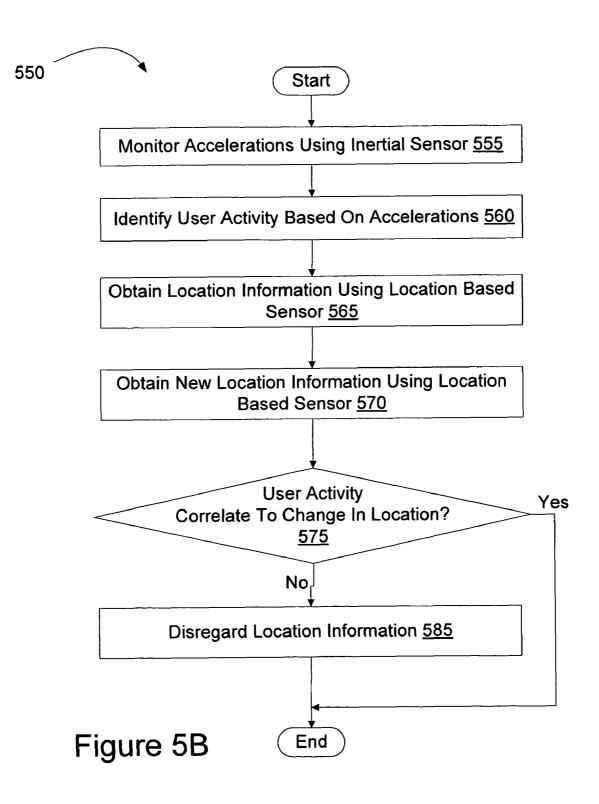


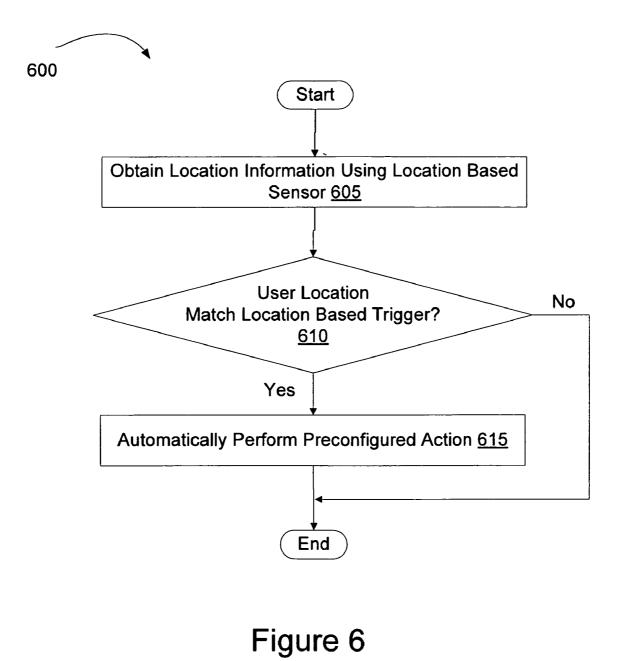


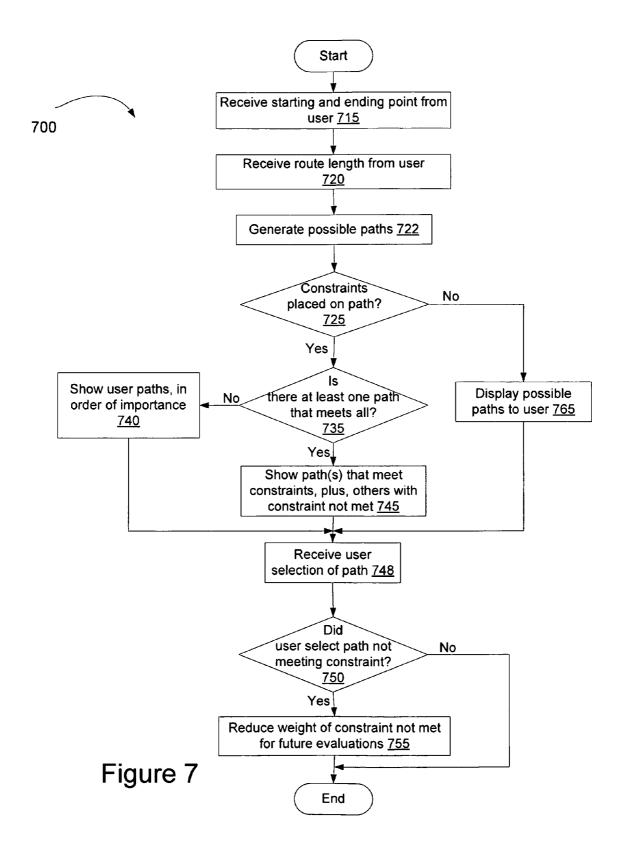


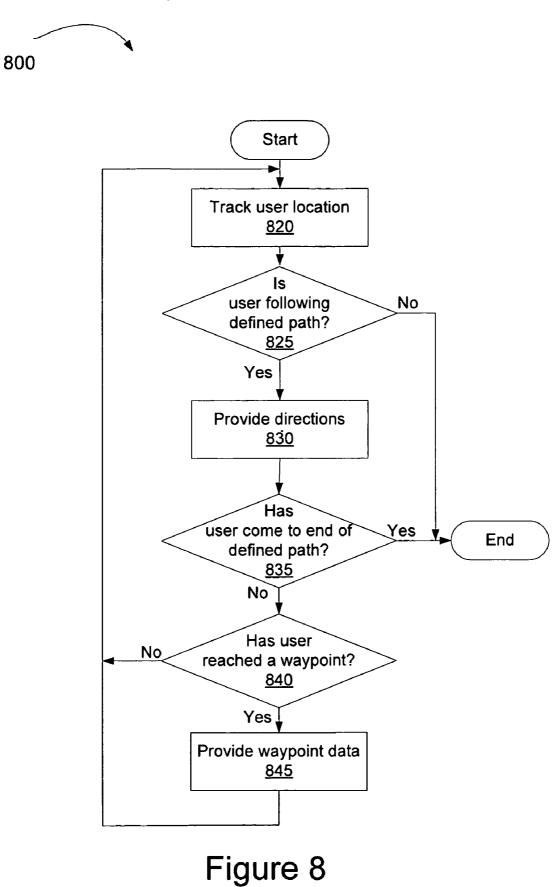


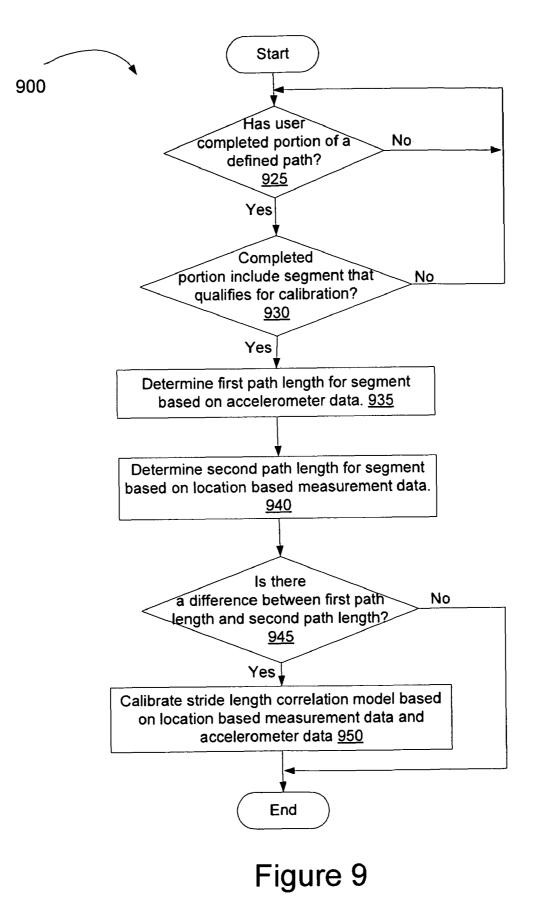












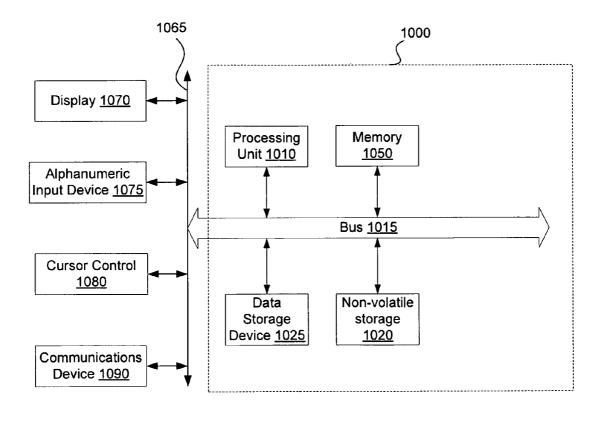


Figure 10

50

60

## SENSOR FUSION FOR ACTIVITY IDENTIFICATION

#### FIELD OF THE INVENTION

This invention relates to monitoring human activity, and more particularly to accurately calculating user activity statistics using a location based sensor and an inertial sensor.

#### BACKGROUND

The development of Micro-Electro-Mechanical Systems (MEMS) technology has enabled manufacturers to produce inertial sensors (e.g., accelerometers) that have a small size, cost, and power consumption. Global positioning system (GPS) sensors have also been developed that are of small size, cost and power consumption. Some manufacturers of unmanned aerial vehicles (UAVs) have begun using navigation systems that combine sensor readings of inertial sensors  $_{20}$ and sensor readings of GPS sensors via sensor fusion to improve navigation. UAVs always perform the same type of motions (flight in a forward direction). Therefore, the navigation systems are not required to identify different types of activities. Nor are the navigation systems capable of perform- 25 ing activity identification. Moreover, the navigation systems are also incapable of determining activity statistics associated with particular activities.

Recent advances have enabled inertial sensors and GPS sensors to be installed in a limited number of mobile com- <sup>30</sup> mercial electronic devices such as cellular phones and portable computers. However, no such mobile devices are currently offered that perform sensor fusion to combine GPS sensor readings and inertial sensor readings.

#### BRIEF DESCRIPTION OF THE DRAWINGS

The present invention is illustrated by way of example, and not by way of limitation, and can be more fully understood with reference to the following detailed description when 40 considered in connection with the following figures:

FIG. 1 is a block diagram illustrating an electronic device, in accordance with one embodiment of the present invention;

FIG. **2** illustrates a block diagram of an activity monitoring system, in accordance with one embodiment of the present 45 invention;

FIG. **3** illustrates a flow diagram for a method of monitoring human activity using an inertial sensor and a location based sensor, in accordance with one embodiment of the present invention;

FIG. 4 illustrates a flow diagram for a method of monitoring human activity using an inertial sensor and a location based sensor, in accordance with another embodiment of the present invention;

FIG. **5**A illustrates a flow diagram for a method of filtering 55 user activities based on location information, in accordance with one embodiment of the present invention;

FIG. **5**B illustrates a flow diagram for a method of filtering location information based on acceleration measurements, in accordance with one embodiment of the present invention;

FIG. 6 illustrates a flow diagram for a method of automatically initiating actions based on location measurements, in accordance with one embodiment of the present invention; and

FIG. **7** illustrates a flow diagram for a method of planning 65 a route, in accordance with one embodiment of the present invention;

FIG. 8 illustrates a flow diagram for a method of tracking user progress along a defined path, in accordance with one embodiment of the present invention;

FIG. 9 illustrates a flow diagram for a method of calibrating a stride length correlation model, in accordance with one embodiment of the present invention; and

FIG. **10** illustrates a block diagram of a machine in the exemplary form of a computer system, in accordance with one embodiment of the present invention.

#### DETAILED DESCRIPTION

Embodiments of the present invention are designed to monitor human activity using multiple sensors. In one embodiment, a mobile device monitors accelerations using an inertial sensor. A user activity is identified based on the accelerations. Examples of user activities include walking, running, rollerblading, bicycling, etc. A first calculation is made of a user activity statistic associated with the user activity based on the accelerations. User activity statistics include periodic human motion counts, distance traveled, location, calories burned, etc. Location information is obtained by a location based sensor. A second calculation is made of the user activity statistic based on the location information. The final user activity statistic is calculated based on the first calculation and the second calculation.

FIG. 1 is a block diagram illustrating an electronic device 100, in accordance with one embodiment of the present invention. Electronic device 100 may be a cellular phone, wrist watch, mp3 player, personal digital assistant (PDA), mobile game console, laptop computer, or any other device which can support at least two sensors and be carried by a user.

In one embodiment, the electronic device **100** is a portable electronic device that includes one or more inertial sensors **135** and one or more location based sensors **165**. The inertial sensor **135** may measure accelerations along a single axis or multiple axes, and may measure linear as well as rotational (angular) accelerations. In one embodiment, one or more 40 inertial sensors together provide three dimensional acceleration measurement data.

The inertial sensor 135 may generate acceleration measurement data 175 continuously, or at a sampling rate that may be fixed or variable. In one embodiment, the inertial sensor 135 receives a timing signal from a timer (not shown) to take measurements at the sampling rate.

The location based sensor **165** can include a single location based sensor, or multiple location based sensors (e.g., multiple different types of location based sensors). In one embodiment, the location based sensor **165** includes a global positioning system (GPS) sensor, which may include a GPS antenna and a GPS receiver. The GPS sensor obtains location information from one or more GPS satellites.

In one embodiment, the location based sensor **165** includes a network localization sensor. A network localization sensor determines a position by receiving signals from multiple sources that have known locations, and calculating the position based on the combined signals using trigonometric relations. Network localization sensors may determine location based on trilateration, multilateration and/or triangulation. The signals used to determine location may be radio frequency (RF) signals formatted according to the Bluetooth protocol, Zigbee protocol, wireless fidelity (WiFi) protocol, global system for mobile communications (GSM) protocol, 3G mobile communications protocol, etc. For example, a first network localization sensor may perform network triangulation using signals received from a mobile phone service pro-

vider's cell towers. In another example, a second network localization sensor may perform triangulation using wireless fidelity (WiFi) signals received from multiple nearby WiFi access points (e.g., hotspots).

In one embodiment, the location based sensor 165 includes 5 a radio frequency identification (RFID) reader that reads transponders (e.g., passive integrated transponders (PITs)). Each transponder may report a specific location. When, for example, a transponder that reports location A is read, the location based sensor 165 knows to a high degree of certainty 10 that the electronic device 100 is at location A. Alternatively, the location based sensor 165 may itself include a PIT that is read by an RFID reader at a known location. Upon the PIT being read by a particular RFID reader having a known location, the location based sensor 165 may learn its current 15 location

Multiple location based sensors 165 may be used separately or together. When used separately, each location based sensor 165 may independently determine a location of the electronic device 100, and report the location to a location 20 processor 170. When used together, the capabilities of one location based sensor 165 can be used to augment the capabilities of another location based sensor 165. Examples of such cooperative use of location based sensors 165 include assisted GPS and enhanced GPS, in which location data 25 reported by a network localization sensor is used to augment a GPS sensor. A single location may then be reported to the location processor 170.

The location based sensor 165 may generate location information continuously, or at a sampling rate that may be fixed or 30 variable. In one embodiment, the location based sensor 165 receives a timing signal from a timer (not shown) to take measurements at the sampling rate. The location based sensor 165 may obtain location measurements at a sampling rate that is the same as or different from the sampling rate at which the 35 inertial sensor **135** collects acceleration measurement data.

The location based sensor (or location based sensors) 165 can report a position of the electronic device 100 as a latitude and longitude, and may report a horizontal accuracy. In one embodiment, the horizontal accuracy of the location is 40 mined by the motion processor 120 is a distance traveled. A reported as a confidence radius. For example, a location may be reported with a horizontal accuracy of 10 m, meaning that the reported location is accurate within a circle having a 10 m radius. Accuracy of the location may vary from about 10 m to about 300 m for location data obtained by a GPS sensor, 45 depending on user location (e.g., in a city, under open sky, under a tree, in a building, etc.). The location information may further include an altitude, and may include a vertical accuracy. The location information may also include a time that the location was recorded.

In one embodiment, the inertial sensor 135 is coupled to a motion processor 120. The motion processor 120 processes acceleration measurement data received from the inertial sensor 135 to identify user activities. Examples of user activities that can be identified include walking, running, roller blading,  $\,$  55  $\,$ bicycling, cross country skiing, and other repetitive motionbased activities. The motion processor 120 also estimates user activity statistics based on the acceleration measurement data. User activity statistics may include multiple statistics associated with user activities (e.g., running and/or walking). 60 Examples of user activity statistics include data about recent workouts, distance traveled per workout, distance traveled per day, average speed, highest speed, average incline of surface traveled, etc.

The motion processor 120 may identify a current user 65 activity from a plurality of identifiable user activities. In one embodiment, the motion processor 120 identifies a user activ4

ity by monitoring for different events, each event indicative of a different type of activity. Events occur when certain motion criteria are satisfied (e.g., when a motion signature indicative of a step occurs within a certain period). In one embodiment, when enough events indicative of a particular user activity are detected, the motion processor 120 identifies the activity as being performed by the user. In one embodiment, events may include positive events (ones that must be met to classify a motion in a certain way) and negative events (ones that indicate that a motion cannot be classified certain way).

Once the motion processor 120 has identified a user activity, the motion processor 120 may apply a set of motion criteria specific to the identified activity to estimate one or more user activity statistics (e.g., to detect appropriate periodic human motions). Motion criteria may include acceleration thresholds (e.g., a step may be counted if the measured acceleration is below a first threshold and/or above a second threshold), acceleration comparison requirements (e.g., a step may be counted if a current measurement of acceleration is above or below one or more previous measurements of acceleration), cadence windows (e.g., a step may be counted if accelerations characteristic of a step occur within a certain timeframe as measured from a previous step), etc.

One type of user activity statistic that the motion processor 120 can determine is a number of steps (or other periodic human motions) taken. In one embodiment, a series of motion criteria are applied to the acceleration measurement data to detect steps or other periodic human motions. If each of the motion criteria are satisfied, a step may be identified, and counted. Alternatively, if a sufficient number of the motion criteria are satisfied, without a number of negative events, a step may be counted. In one embodiment, a different set of motion criteria may apply for running, for walking, and/or for other periodic human motions. For example, a first threshold and first cadence window may be used to determine if a step has occurred while a user is running, and a second threshold and second cadence window may be used to determine if a step has occurred while a user is walking.

Another type of user activity statistic that can be deteruser's stride length can be determined for a step based on gait characteristics associated with the step. Examples of gait characteristics include step cadence, heel strike, and other gait characteristics that can be derived from acceleration measurements. For example, if a step cadence of 70 steps per minute and a specific heel strike are detected, a stride length of 2 ft. may be determined. Step detection and the calculated stride length of each step can then be used to calculate distance traveled.

In one embodiment, the stride length is determined by comparing gait characteristics to a stride length correlation model. The stride length correlation model correlates stride lengths to steps (or other periodic human motions) based on gait characteristics associated with the step (e.g., step cadence, heel strike, and other gait characteristics that can be derived from acceleration measurements). In one embodiment, the stride length correlation model includes a stride length algorithm that identifies a specific stride length when one or more gait characteristics are used as input. The stride length algorithm may vary depending on user attributes (e.g., depending on user weight, height, athletic ability, etc.).

In one embodiment, the stride length correlation model includes a stride length data structure (e.g., a lookup table, tree, etc.) that has a collection of entries. Each entry may associate a specific set of gait characteristics with a specific stride length. For example, the data structure may include a first entry associating a cadence of 70 steps per minute with a stride length of 2.6 feet, a second entry associating a cadence of 100 steps per minute with a stride length of 3 feet, etc. Each entry in the data structure may be associated with a range of gait characteristics. Therefore, for example, the cadences of 5-10 steps per minute may all be associated with a stride 5 length of 2 feet in an entry. The use of a data structure may require less computing power than the use of the algorithm. The greater the number of entries, the more accurate the data structure, but the more memory it may require.

Other user activity statistics that the motion processor **120** 10 can estimate include calories burned, route traveled, average speed of travel, maximum speed of travel, workout intensity, vertical distance traveled, and so on. These user activity statistics may be determined based on knowledge of user attributes (e.g., user weight, height, age, athletic ability, etc.), 15 current user activity, and acceleration measurement data.

In one embodiment, steps (or other periodic human motions) may be accurately counted, and speed and distance traveled may be accurately determined by the motion processor **120**, regardless of the placement and/or orientation of the 20 electronic device **100** on a user. In a further embodiment, steps may be accurately counted, and speed and distance may be accurately determined, whether the electronic device **100** maintains a fixed orientation or changes orientation during use. In one embodiment, this can be achieved by monitoring 25 the acceleration measurements to determine a dominant axis (axis that is most affected by gravity), and identifying a relationship between the axes of the inertial sensor and an orientation of the user based on the dominant axis.

In one embodiment, the motion processor 120 determines 30 an accuracy of the calculated user activity statistics, as well as a confidence for the determined user activity. The accuracy can be determined based on the regularity (e.g., repeatability) of the user's motions, a number of positive events and negative events that are identified, motion criteria that are satisfied, 35 etc. In one embodiment, the accuracy/confidence of the user activity and the user activity statistics are reported as a percentage of certainty. For example, the motion processor 120 may determine that there is a 94% likelihood that the user is walking at a cadence of 25 steps per minute. Alternatively, the 40 confidence may be reported as a standard deviation, probability distribution, etc. In one embodiment, the motion processor 120 can report multiple user activities, and a likelihood that each is being performed. For example, the motion processor 120 may determine that there is a 35% likelihood that the user 45 is running and a 65% likelihood that the user is speed walking.

In one embodiment, the map is used to plan a path between a starting location and an ending location. Path planning is described in greater detail below with reference to FIG. 7. In one embodiment, the map is used to direct a user through a 50 path and/or to provide instructions to the user as the user traverses the path. Such an embodiment is described in greater detail below with reference to FIG. 8.

Referring to FIG. 1, in one embodiment, the location based sensor 165 is coupled to a location processor 170. The loca-55 tion processor 170 processes location measurement data received from the location based sensor 165. Based on the location information, the location processor 170 estimates user activity statistics such as speed of travel, route traveled, etc. 60

In one embodiment, the location processor **165** receives location information from multiple location based sensors **165**. The location processor **170** may determine which of the location based sensor **165** is providing the most accurate location information, and use that location information to 65 estimate user activity statistics. In one embodiment, the location processor **170** determines an accuracy of each of the user 6

activity statistics that it estimates. The accuracy of the user activity statistics may be determined based on an accuracy of the location information reported by the location based sensor **165**.

In one embodiment, the location processor **170** includes a map (or has access to a map, such as from a web mapping service). The user location may be compared to the map to determine the type of terrain that the user is traveling on. For example, the location processor **170** may determine that the user is traveling on a paved sidewalk, on a dirt trail, on a track, in a building, etc.

In one embodiment, the location processor 170 automatically performs an action when a predetermined location is identified. The action may be initiating a run application, or another appropriate action. The predetermined locations may be configured by a user. Additionally, some predetermined locations may be set by default. For example, gym locations may be configured by default so that a sports training application is automatically launched if a user location matches a location of a gym. In one embodiment, locations of particular items of training equipment within a gym can also be set. These locations may be identified, for example, using an RFID reader. The electronic device 100 can then determine information about the training equipment on which a user is training to more accurately log a workout. Alternatively, the user may indicate such locations. Alternatively a map of the gym layout may be acquired, which specifies such locations.

In one embodiment, the location processor **170** can set the predetermined location and/or the action based on repeated user behavior. For example, if the user typically starts a run at a first location and stops the run at a second location, these locations may be automatically recorded into memory, and associated with a run application. Of course, as at a track, the first and the second location may be the same location. The run application may then automatically be started when the user is located at the first location, and may automatically be terminated when the user is located at the second location. Therefore, the user may perform a run, and have the run recorded, without having to manually launch a run application.

In one embodiment, the motion processor 120 is connected with the location processor 170. The location processor 170 may send location information and/or estimated user activity statistics (including estimated accuracies) to the motion processor 120. The motion processor 120 may compare the received data to the user activity and/or the user activity statistics estimated by the motion processor 120. If the received data has a high accuracy and the user activity and/or estimated user activity statistic calculated by the motion processor 120 have a low accuracy, the motion processor 120 may determine a new user activity and/or estimate a new user activity statistic. For example, if the motion processor 120 had originally determined that the user activity is walking, and the location processor 170 reports with a high degree of accuracy that the user is traveling at a speed that exceeds a user's maximum walking speed, the motion processor 120 may determine that the user is running, or that the user is riding in a car.

In one embodiment, if the location information (GPSbased, network triangulation, etc.) has a high accuracy, and the user activity and/or user activity statistics calculated by the motion processor have a low accuracy, the motion processor uses the location information to perform calibration. In one embodiment, the motion processor **120** calibrates a stride 65 length correlation model using the location information.

In one embodiment, motion processor **120** calibrates a stride length correlation model based on received location

65

information that identifies a distance traveled. Such received location information may be correlated to gait characteristics that were collected while the received distance was walked or run. This correlation may then be compared to the stride length correlation model. If the correlation based on the 5 received location information does not match the stride length correlation model, then the stride length correlation model may be modified or replaced.

In one embodiment, calibrating the stride length correlation model includes generating a new data structure using a data structure generation algorithm. The data structure generation algorithm may use as inputs user attributes (e.g., height, weight, age, etc.) and/or a stride length vs. gait characteristic correlation determined based on received distance information. Therefore, a new data structure can be produced 15 that is tailored to user attributes of a specific user and/or based on empirical data taken of the specific user. Each entry in the new data structure may be more accurate for the user than entries in an uncalibrated data structure.

In another embodiment, calibrating the stride length cor- 20 relation model includes adjusting entries in an existing data structure. Such adjustments may include shifting entries (e.g., adjusting entry values up or down), compressing entries (e.g., causing entries to represent a smaller range of gait characteristics), stretching entries (e.g., causing entries to represent a 25 greater range of gait characteristics), scaling entries (e.g., multiplying entries by a percentage or scaling factor), etc. Adjustments may be made based on one or more of user attributes and a stride length vs. gait characteristic correlation determined based on received distance information. For 30 example, a global shift may be applied to entries if a user walked 1 mile, but a distance of 1.5 miles was measured. Such a global shift could include shifting down the entries to reflect that the actual stride length is shorter than represented by the data structure. Alternatively, if only a few entries in the data 35 structure are off, then only those entries may be shifted.

In yet another embodiment, calibrating the stride length correlation model includes modifying a stride length algorithm. Constants and/or variables that apply to user attributes may be modified. Moreover, adjustments may be made to the 40 algorithm based on a stride length vs. gait characteristic correlation determined based on received distance information.

Calibration logic 220 may further calibrate an incline adjustment factor (not shown). The incline adjustment factor may be applied to the stride length correlation data when an 45 incline is detected. For example, when a user walks uphill, the user is likely to take smaller steps than when that user walks on level terrain. This difference in stride length may be accounted for using the incline adjustment factor. A value of the incline adjustment factor that is applied to the stride length 50 correlation model may depend on a degree of incline and on user attributes. The incline adjustment factor may be calibrated in the manners discussed above with reference to the stride length correlation model.

The motion processor 120 may also send estimated user 55 activity statistics to the location processor 170. The location processor 170 may compare the received user activity statistics to user activity statistics estimated by the location processor 170 and/or to location information received from the location based sensor 165. If the received user activity statis- 60 tics have a high accuracy, the location processor 170 may use the received user activity statistics to determine that the location based sensor **165** has not locked in on a GPS signal yet, or to lower the accuracy rating of the location information from the location based sensor 165.

In one embodiment, the motion processor 120 and location processor 170 are connected with a calculating logic 185. The 8

estimated user activity statistics determined by each of the location processor 170 and the motion processor 120 are reported to the calculating logic 185, along with confidence interval of the estimations. The calculating logic 185 combines the two estimated user activity statistics to calculate more accurate final user activity statistics. The calculating logic 185 can use information from the motion processor 120 and the location processor 170 in conjunction to accurately count steps, determine speed of travel, determine distance traveled, etc.

In one embodiment, the calculating logic 185 applies a weight to each of the received user activity statistic estimations based on the reported accuracy of the estimations. The reported accuracy may range from around 1% accuracy to around 99% accuracy. In example, if the location processor 170 generated an estimation for a distance traveled that was 10 miles, with an 80% accuracy, and the motion processor 120 generated a distance traveled estimation of 11 miles with a 90% accuracy, these estimations may be combined as follows:  $\frac{1}{17}(10) + \frac{1}{17}(11) = 10.26$  miles. Alternatively, other algorithms may be used to combine the user activity statistics. For example, some user activity statistic estimations of the motion processor 120 may be weighted more heavily than those with an equivalent accuracy rating from the location processor 170. In one embodiment, if an accuracy rating of a user activity statistic estimated by a processor falls below a threshold, the estimation associated with the accuracy rating is not used at all. In such an instance, the calculating logic 185 may completely rely upon the estimation of the other processor(s).

In one embodiment, the location based sensor 165, inertial sensor 135 and calculating logic 185 are connected with a memory 110. Memory 110 may include one or more of volatile memory (e.g., random access memory (RAM)), nonvolatile memory (e.g., read only memory (ROM), or flash memory), a hard disk drive, an optical drive, etc. Memory 110 may comprise multiple memories, i.e. a RAM memory used as a buffer, and a flash memory used to store other data. The location based sensor 165 and inertial sensor 135 store sensor data 175 (e.g., acceleration measurement data and location information) in memory 110. In one embodiment, a buffer may collect acceleration measurement data and/or location information, and the buffered data may be used by motion processor 120 and/or location processor 170 for their calculations. In such an embodiment, motion processor 120 and/or location processor 170 may also be connected to memory 110. In one embodiment, once the calculating logic 185 calculates user activity statistics 180, it stores them in memory 110.

In one embodiment, motion processor 120, location processor 170 and calculating logic 185 are logics executed by a microcontroller 115, field programmable gate array (FPGA), application specific integrated circuit (ASIC), or other dedicated processing unit. In another embodiment, one or more of the motion processor 120, location processor 170 or calculating logic 185 may be logics executed by a central processing unit. Alternatively, one or more of the motion processor 120, location processor 170 or calculating logic 185 may include a state machine (e.g., an internal logic that knows how to perform a sequence of operations), a logic circuit (e.g., a logic that goes through a sequence of events in time, or a logic whose output changes immediately upon a changed input), or a combination of a state machine and a logic circuit.

FIG. 2 illustrates a block diagram of an activity monitoring system 200, in accordance with one embodiment of the present invention. The activity monitoring system 200 may monitor the activity of one or more users connected thereto. Records of such user activity may be maintained by the activity monitoring system 200. In one embodiment, the activity monitoring system 200 includes a mobile device 205 and a server 210.

In one embodiment, the mobile device 205 operates in 5 conjunction with the server 210 to determine step count, speed of travel, distance traveled, and/or other user activity statistics. In the illustrated embodiment, mobile device 205 and server 210 are connected via a network 210, which may be a public network (e.g., internet) or private network (e.g., 10 local area network (LAN), intranet, etc.). Alternatively, connections may be established directly between server 210 and mobile device 205. Wireless connections may be established (directly between devices or via network 215) using any wireless data transfer protocol, such as Bluetooth, radiofre- 15 quency (RF), wireless local area network (WLAN), infrared, cellular networks including global system for mobile communications (GSM), code division multiple access (CDMA), integrated digital enhanced network (iDEN), etc. Wired connections may be established using firewire, Ethernet, univer- 20 sal serial bus (USB), etc.

Mobile device **205** may be a mobile phone, PDA, pedometer, etc. In one embodiment, the mobile device **105** corresponds to electronic device **100** of FIG. **1**. In a further embodiment, the mobile device **205** includes a motion pro-25 cessor **220** and a location processor **225**. The motion processor **220** and location processor **225** in one embodiment operate as described in FIG. **1** with reference to location processor **170** and motion processor **120**.

Motion processor **220** and location processor **225** are connected to a local calculating logic **230**. The local calculating logic **230** receives user activity statistic estimations from the motion processor **220** and location processor **225**, and calculates user activity statistics from the estimations on the fly (in real time). In the context of a sports application, this enables a user to be constantly apprised of his or her workout progress. However, in mobile devices **205** that have limited processing power, and/or that can dedicate only minimal processing power to the motion processor **220**, location processor **225** and local calculating logic **230**, the calculated user 40 activity statistics may have reduced accuracy. To improve the accuracy of calculated user activity statistics, user activity statistics may be calculated by server **210** in one embodiment.

Server 210 may be a personal computer (desktop or laptop), network server, game kiosk, etc. Server 210 may receive 45 user activity statistics, acceleration measurement data, user characteristics, etc. from the mobile device 205 directly or via the network 215. In one embodiment, server 210 includes a remote calculating logic 235. Remote calculating logic 235 uses the received user activity statistics, acceleration mea- 50 surement data, user characteristics, etc. to recalculate the user activity statistics. The server 210 may have more processing power than mobile device 205, and may calculate the user activity statistics to a higher level of accuracy. In one embodiment, remote calculating logic 235 calculates user activity 55 statistics, and transmits the calculated user activity statistics to the mobile device pseudo-real time. Such transmissions and calculations may be made pseudo-real time where a connection of sufficient bandwidth (a connection in which constant acceleration data, location data and user activity statis- 60 tics can be transmitted with minimal lag) is established between the mobile device 205 and the server 210. In another embodiment, the remote calculating logic 235 recalculates the user activity statistics after a user activity has ended (e.g., after the user has finished a run). The server 210 can recon- 65 struct an entire user event/activity after the fact with increased accuracy.

FIG. 3 illustrates a flow diagram for a method 300 of monitoring human activity using an inertial sensor and a location based sensor, in accordance with one embodiment of the present invention. The method may be performed by processing logic that may comprise hardware (e.g., circuitry, dedicated logic, programmable logic, microcode, etc.), software (such as instructions run on a processing device), or a combination thereof. In one embodiment, method 300 is performed by the electronic device 100 of FIG. 1.

Referring to FIG. **3**, method **300** includes monitoring accelerations (block **305**). Monitoring accelerations may include obtaining acceleration measurement data from one or more inertial sensors and/or other acceleration monitoring devices. At block **310**, a motion processor processes the accelerations to identify a user activity. Examples of user activities that can be identified include walking, running, bicycling, rollerblading, etc. In one embodiment, the user activity is identified by monitoring for different events, each event indicative of a different type of activity. When enough events indicative of a particular user activity are detected, the user activity may be identified.

At block 315, the motion processor makes a first estimation of a user activity. The user activity statistic may be estimated based on the acceleration measurement data. User activity statistics may include multiple statistics associated with user activities (e.g., running and/or walking). Examples of user activity statistics include data about recent workouts, distance traveled per workout, distance traveled per day, average speed, highest speed, average incline of surface traveled, etc. User activity statistics may be identified by applying a set of motion criteria specific to the identified activity. Motion criteria may include acceleration thresholds (e.g., a step may be counted if the measured acceleration is below a first threshold and/or above a second threshold), acceleration comparison requirements (e.g., a step may be counted if a current measurement of acceleration is above or below one or more previous measurements of acceleration), cadence windows (e.g., a step may be counted if accelerations characteristic of a step occur within a certain timeframe as measured from a previous step), etc.

At block **318**, a first accuracy of the first estimation is determined. The first accuracy may be in the form of a percentage of accuracy, a standard deviation, or other confidence rating.

At block **320**, a location processor obtains location information using a location based sensor. Examples of location based sensors include a GPS sensor, a network localization sensor, a transponder, etc. At block **325**, the location processor makes a second estimation of the user activity statistic based on the location information. At block **330**, the location processor determines accuracy for the second estimation.

At block **335**, a calculating logic weights the first estimation and the second estimation based on the first accuracy and the second accuracy. The calculating logic may be a local calculating logic (e.g., that operates on a mobile device on which the location processor and motion processor operate) or a remote calculating logic (e.g., that is hosted by a server). At block **340**, the calculating logic calculates the user activity statistic based on the first estimation and the second estimation. The user activity statistic may be calculated on the fly, or after a user activity has ended. If this process was calculated at the end of the workout, the method then ends. If the process was calculated while the workout was still going on, the process returns to block **315** to continue monitoring.

FIG. 4 illustrates a flow diagram for a method 400 of monitoring human activity using an inertial sensor and a location based sensor, in accordance with another embodi-

ment of the present invention. The method may be performed by processing logic that may comprise hardware (e.g., circuitry, dedicated logic, programmable logic, microcode, etc.), software (such as instructions run on a processing device), or a combination thereof. In one embodiment, method **400** is performed by the monitoring system **200** of FIG. **2**.

Referring to FIG. **4**, method **400** includes monitoring accelerations by a mobile device (block **405**). Monitoring accelerations may include obtaining acceleration measure-<sup>10</sup> ment data from one or more inertial sensors and/or other acceleration monitoring devices. At block **410**, the mobile device obtains location information using a location based sensor. At block **415**, the accelerations and the location information are transmitted to an external computing device (e.g., 15 a server). In one embodiment, the location information and accelerations are transmitted wirelessly (e.g., via WiFi, GSM, 3G, Bluetooth, etc.).

At block **420**, it is determined whether a user activity has ended. Such a determination may be made by the mobile 20 device or by the external device. If the user activity has ended, the method proceeds to block **430**. If the user activity has not ended, the method proceeds to block **425**.

At block **425**, the mobile device receives a user activity statistic that has been calculated by the external computing <sup>25</sup> device. In one embodiment, this user activity statistic may be displayed to the user. The method then returns to block **405** to continue monitoring for accelerations.

At block **430**, the mobile device receives a calculated final activity data, or reconstruction, of an event that includes 30 multiple user activity statistics. The event may be a workout session (e.g., a run), and may include, for example, number of laps, distance traveled, route traveled, number of steps, average running speed, and so on. The final activity data may alter the activity data that was displayed to the user during the 35 work-out. However, the final activity data will be more accurate, in one embodiment, since it will include data from multiple sensors.

FIG. **5**A illustrates a flow diagram for a method **500** of filtering user activities based on location information, in 40 accordance with one embodiment of the present invention. The method may be performed by processing logic that may comprise hardware (e.g., circuitry, dedicated logic, programmable logic, microcode, etc.), software (such as instructions run on a processing device), or a combination thereof. In one 45 embodiment, method **500** is performed by the electronic device **100** of FIG. **1**.

Referring to FIG. **5**A, method **500** includes monitoring accelerations using an inertial sensor housed in a mobile device (block **505**). At block **510**, a motion processor pro- <sup>50</sup> cesses the accelerations to identify a user activity. At block **515**, a location processor obtains location information using a location based sensor. In one embodiment, the location information is a latitude and longitude. In one embodiment, a location processor utilizes map data to map the latitude and <sup>55</sup> longitude to a map location.

At block **525**, the accuracy of the user activity is verified using the location information. The mobile device can determine, for example, whether a user location has changed too quickly for the identified user activity. For example, if the user <sup>60</sup> is moving at a speed of around 50 mph, it can be determined that the user is not walking. For another example, if the user is jogging at a steady pace, but the location data indicates that the user is travelling through various buildings, there is a mismatch between the user activity and the map location <sup>65</sup> information. If the location information excludes the identified user activity, the method proceeds to block **530**, and a

new user activity is identified. In another embodiment, the accuracy rating of the user activity and/or location information is changed due to the mismatch.

If the location information does not exclude the calculated user activity, the method ends.

FIG. **5**B illustrates a flow diagram for a method **550** of filtering location information based on acceleration measurements, in accordance with one embodiment of the present invention. The method may be performed by processing logic that may comprise hardware (e.g., circuitry, dedicated logic, programmable logic, microcode, etc.), software (such as instructions run on a processing device), or a combination thereof. In one embodiment, method **550** is performed by the electronic device **100** of FIG. **1**.

Referring to FIG. **5**B, method **550** includes monitoring accelerations using an inertial sensor housed in a mobile device (block **555**). At block **560**, a motion processor processes the accelerations to identify a user activity.

At block **565**, a location processor obtains location information using a location based sensor. At block **570**, the location processor obtains new location information using the location based sensor. At block **575**, the location processor compares the change in location to the user activity and/or the accelerations. If the user activity correlates to the change in location, the method ends. If the user activity does not correlate to the change in location, the method proceeds to block **585**, and the location information is disregarded. The method then ends.

FIG. 6 illustrates a flow diagram for a method 600 of automatically initiating actions based on location measurements, in accordance with one embodiment of the present invention. The method may be performed by processing logic that may comprise hardware (e.g., circuitry, dedicated logic, programmable logic, microcode, etc.), software (such as instructions run on a processing device), or a combination thereof. In one embodiment, method 600 is performed by the electronic device 100 of FIG. 1.

Referring to FIG. **6**, method **600** includes obtaining location information using a location based sensor (block **605**). At block **610**, a location processor determines whether a current location matches a location based trigger. The location based trigger may have been programmed by a user, or may have been automatically determined based on repeated user behavior. For example, if a user is detected to repeatedly begin a run at a particular location, a run application may be automatically initiated when the user is detected to be at the particular location. If the current location matches a location based trigger, the method proceeds to block **615**. Otherwise, the method ends.

At block **615**, a preconfigured action is automatically performed (e.g., starting a run application). The method then ends.

FIG. 7 illustrates a flow diagram for a method **700** of planning a route, in accordance with one embodiment of the present invention. The method may be performed by processing logic that may comprise hardware (e.g., circuitry, dedicated logic, programmable logic, microcode, etc.), software (such as instructions run on a processing device), or a combination thereof. In one embodiment, method **700** is performed by the electronic device **100** of FIG. **1**.

Referring to FIG. 7, at block **715**, an electronic device receives a starting point and an end point from a user. At block **720**, the electronic device receives a route length from the user. At block **722**, the method generates one or more possible paths between the starting point and the end point.

At block **725**, the method determines whether any constraints have been placed on paths between the starting point and the ending point. Examples of constraints include number of turns, amount of vertical distance traveled, preferred types of terrain to travel over, estimated time to completion, and so on. Constraints may also include specific waypoints. For example, a user may indicate that the path should pass 5 through a first location and a second location. The user may further indicate that the path should pass through the first location before passing through the second location. If one or more constraints are placed on the path, the method proceeds to block **735**. If no constraints are placed on the path, the 10 method proceeds to block **765**. In one embodiment, the possible paths are generated before a user has input constraints. Alternatively, the user may input constraints before the method generates possible paths.

At block **765**, possible paths are displayed to a user. The 15 method then proceeds to block **748**.

At block **735**, the method determines whether there is at least one path that meets all constraints that have been specified by a user. If there is a path that meets all constraints, the method proceeds to block **745**. If no path meets all con- 20 straints, the method proceeds to block **740**.

At block **740**, user paths are displayed in an order of importance. Those paths that meet the most constraints are shown first (e.g., at the top of a list), while those paths that meet the fewest constraints are shown last, or not shown at all. In one 25 embodiment, the constraints are each associated with an importance value. The importance value indicates how important it is to a user that a particular constraint be met. Those paths that meet constraints that have a high importance value appear are displayed before those that meet constraints 30 that have a lower importance value. The importance value may be input by the user, or may be preconfigured.

At block **745**, paths that meet all constraints are displayed. In one embodiment, paths that do not meet all constraints are also displayed. Paths that do not meet constraints may be 35 displayed as discussed with reference to block **740**. The method proceeds to block **748**.

At block **748**, a user selection of a path is received. At block **750**, the method determines whether the user selected a path that failed to meet all constraints. If the user did not choose a 40 path that failed to meet all constraints (e.g., if there were no constraints, or if all constraints were met), the method ends. If the user chose a path that failed to meet all constraints, the method continues to block **755**, and the importance value of the constraints that were not met are lowered for future evalu- 45 ations. The method then ends.

FIG. 8 illustrates a flow diagram for a method 800 of tracking user progress along a defined path, in accordance with one embodiment of the present invention. The method may be performed by processing logic that may comprise 50 hardware (e.g., circuitry, dedicated logic, programmable logic, microcode, etc.), software (such as instructions run on a processing device), or a combination thereof. In one embodiment, method 800 is performed by the electronic device 100 of FIG. 1. 55

Referring to FIG. 8, at block 820, the method tracks user location. User location may be tracked using one or more location based sensors.

At block **825**, the method determines whether the user is following a defined path. The defined path may be a track, <sup>60</sup> trail, street, or other physically discernable path. The method may determine that the user is following such a defined path by comparing the user location to a map. The defined path may also be a predetermined path that has been selected by the user. For example, the user may input a destination, and a <sup>65</sup> defined path may be determined that will lead the user from a current location or input starting location to the input desti-

nation. Such a predetermined path may not correspond to a physically discernible path such as a trail or street. If the user is following a defined path, the method proceeds to block **830**. Otherwise the method ends.

A block **830**, the method provides directions to the user. The directions may direct the user, for example, to change direction (e.g., turn right or left) at a specific location. The directions may be provided to the user to keep the user on the defined path. If the user veers from the defined path, the instructions may guide the user back to the defined path.

At block **835**, the method determines whether the user as arrived at an end of the defined path. If the user has arrived at the end of the defined path, the method ends. Otherwise, the method proceeds to block **840**.

At block **840**, the method determines whether the user has reached a waypoint. The waypoint may be a predetermined location that causes the method to perform an action. Examples of actions include providing waypoint data, performing calibration, playing music, etc. If the user has not reached a waypoint, the method returns to block **820**. If the user has reached a waypoint, the method proceeds to block **845**.

At block **845**, the method provides waypoint data. The waypoint data may include current location, user statistics associated with a current run (e.g., average speed, distance traveled, distance remaining in defined path, etc.), and so on. The method then returns to block **820**, and continues to track user location.

FIG. 9 illustrates a flow diagram for a method 900 of calibrating a stride length correlation model, in accordance with one embodiment of the present invention. In one embodiment, the method calibrates the stride length correlation model during a user activity. In another embodiment, the method calibrates the stride length correlation model after a user activity ends. The method may be performed by processing logic that may comprise hardware (e.g., circuitry, dedicated logic, programmable logic, microcode, etc.), software (such as instructions run on a processing device), or a combination thereof. In one embodiment, method 900 is performed by the electronic device 100 of FIG. 1.

Referring to FIG. 9, at block 925, the method determines whether a user has completed a portion of a defined path. The defined path may have been generated as described with reference to FIG. 7. If the user has not completed a portion of the defined path, the method returns to block 925 and again determines whether the user has completed a portion of the defined path. If the user has completed a portion of the defined path. If the user has completed a portion of the defined path, the method continues to block 930.

At block 930, the method determines whether the completed portion includes a segment that qualifies for calibration. In one embodiment, a segment of the path qualifies for calibration if the user's exact route through the segment of the path can be determined to a high degree of accuracy. Such a determination may be made, for example, by laying GPS sensor data over a map, and determining that a user traveled over a physically discernible path such as a trail. In one embodiment, a segment of the path qualifies for calibration if a user traveled over the segment at a consistent pace (e.g., at a regular cadence). For example, if the user ran over the path at a relatively continuous pace of between 8 and 9 minutes per mile, then the segment may qualify for calibration. In one embodiment, a segment qualifies for calibration if the segment is at a consistent grade or slope (e.g., if the segment is flat). In one embodiment, a segment qualifies for calibration if it meets all of the above mentioned criteria, or alternatively if it meets some of the above mentioned criteria. Other criteria may also be used. If no segments of the completed portion

4

qualify for calibration, the method returns to block **925**. If a segment of the completed portion qualifies for calibration, the method proceeds to block **935**.

At block **935**, a first path length is determined for the qualifying segment based on accelerometer data. At block **940**, a second path length is determined for the qualifying segment based on location measurement data (e.g., based on GPS sensor data).

At block **945**, the method determines whether there is a difference between the first path length and the second path length. If there is no difference in the path lengths, the method ends. If there is a difference in the path lengths, the method proceeds to block **950**.

At block **950**, the method calibrates a stride length correlation model based on the location measurement data and the accelerometer data. The stride length correlation model may be calibrated as discussed above with reference to FIG. **1**. The method then ends.

FIG. **10** illustrates a block diagram of a machine in the  $_{20}$  exemplary form of a computer system within which a set of instructions, for causing the machine to perform any one or more of the methodologies discussed herein, may be executed. FIG. **1** is one embodiment of a computer system that may be used with the present invention. It will be apparent to those of ordinary skill in the art, however that other alternative systems of various system architectures may also be used.

Returning to FIG. 10, a data processing system includes a bus or other internal communication means 1015 for commu- 30 nicating information, and a processor 1010 coupled to the bus 1015 for processing information. The system further comprises a random access memory (RAM) or other volatile storage device 1050 (referred to as memory), coupled to bus 1015 for storing information and instructions to be executed 35 by processor 1010. Main memory 1050 also may be used for storing temporary variables or other intermediate information during execution of instructions by processor 1010. The system also comprises a read only memory (ROM) and/or static storage device 1020 coupled to bus 1015 for storing static 40 information and instructions for processor 1010, and a data storage device 1025 such as a magnetic disk or optical disk and its corresponding disk drive. Data storage device 1025 is coupled to bus 1015 for storing information and instructions.

The system may further be coupled to a display device 45 1070, such as a cathode ray tube (CRT) or a liquid crystal display (LCD) coupled to bus 1015 through bus 1065 for displaying information to a computer user. An alphanumeric input device 1075, including alphanumeric and other keys, may also be coupled to bus 1015 through bus 1065 for communicating information and command selections to processor 1010. An additional user input device is cursor control device 1080, such as a mouse, a trackball, stylus, or cursor direction keys coupled to bus 1015 through bus 1065 for communicating direction information and command selec-55 tions to processor 1010, and for controlling cursor movement on display device 1070.

Another device, which may optionally be coupled to computer system **1000**, is a communication device **1090** for accessing other nodes of a distributed system via a network. <sup>60</sup> The communication device **1090** may include any of a number of commercially available networking peripheral devices such as those used for coupling to an Ethernet, token ring, Internet, or wide area network. The communication device **1090** may further be a null-modem connection, or any other <sup>65</sup> mechanism that provides connectivity between the computer system **1000** and the outside world. Note that any or all of the

components of this system illustrated in FIG. **10** and associated hardware may be used in various embodiments of the present invention.

It will be appreciated by those of ordinary skill in the art that any configuration of the system may be used for various purposes according to the particular implementation. The control logic or software implementing the present invention can be stored in main memory **1050**, mass storage device **1025**, or other storage medium locally or remotely accessible to processor **1010**.

It will be apparent to those of ordinary skill in the art that the system, method, and process described herein can be implemented as software stored in main memory **1050** or read only memory **1020** and executed by processor **1010**. This control logic or software may also be resident on an article of manufacture comprising a computer readable medium having computer readable program code embodied therein and being readable by the mass storage device **1025** and for causing the processor **1010** to operate in accordance with the methods and teachings herein.

The present invention may also be embodied in a handheld or portable device containing a subset of the computer hardware components described above. For example, the handheld device may be configured to contain only the bus 1015, the processor 1010, and memory 1050 and/or 1025. The handheld device may also be configured to include a set of buttons or input signaling components with which a user may select from a set of available options. The handheld device may also be configured to include an output apparatus such as a liquid crystal display (LCD) or display element matrix for displaying information to a user of the handheld device. Conventional methods may be used to implement such a handheld device. The implementation of the present invention for such a device would be apparent to one of ordinary skill in the art given the disclosure of the present invention as provided herein.

The present invention may also be embodied in a special purpose appliance including a subset of the computer hard-ware components described above. For example, the appliance may include a processor **1010**, a data storage device **1025**, a bus **1015**, and memory **1050**, and only rudimentary communications mechanisms, such as a small touch-screen that permits the user to communicate in a basic manner with the device. In general, the more special-purpose the device is, the fewer of the elements need be present for the device to function. In some devices, communications with the user may be through a touch-based screen, or similar mechanism.

It will be appreciated by those of ordinary skill in the art that any configuration of the system may be used for various purposes according to the particular implementation. The control logic or software implementing the present invention can be stored on any machine-readable medium locally or remotely accessible to processor **1010**. A machine-readable medium includes any mechanism for storing or transmitting information in a form readable by a machine (e.g. a computer). For example, a machine readable medium includes read-only memory (ROM), random access memory (RAM), magnetic disk storage media, optical storage media, flash memory devices, electrical, optical, acoustical or other forms of propagated signals (e.g. carrier waves, infrared signals, digital signals, etc.).

The following detailed description of embodiments of the invention makes reference to the accompanying drawings in which like references indicate similar elements, showing by way of illustration specific embodiments of practicing the invention. Description of these embodiments is in sufficient detail to enable those skilled in the art to practice the inven-

20

60

tion. One skilled in the art understands that other embodiments may be utilized and that logical, mechanical, electrical, functional and other changes may be made without departing from the scope of the present invention. The following detailed description is, therefore, not to be taken in a limiting sense, and the scope of the present invention is defined only by the appended claims.

In the foregoing specification, the invention has been described with reference to specific exemplary embodiments thereof. It will, however, be evident that various modifications and changes may be made thereto without departing from the broader spirit and scope of the invention as set forth in the appended claims. The specification and drawings are, accordingly, to be regarded in an illustrative rather than a 15 restrictive sense.

What is claimed is:

1. A mobile apparatus comprising:

an inertial sensor to monitor accelerations;

- a motion processor to identify a user activity based on the accelerations and to make a first estimation of a user activity statistic associated with the user activity based on the accelerations, the user activity statistic being a distance traveled, the motion processor further to cali-<sup>25</sup> brate a stride length correlation model based on the accelerations and the second estimation, wherein the stride length correlation model is used to make the first estimation: 30
- a location based sensor to obtain location information;
- a location processor to make a second estimation of the user activity statistic based on the location information; and
- a calculating logic to calculate the user activity statistic 35 based on the first estimation and the second estimation, wherein the calculated user activity statistic is a result of a weighted combination of the first estimation and the second estimation.
- 2. The mobile apparatus of claim 1, further comprising: 40
- a transmitter to transmit the accelerations and the location information to an external computing device; and
- a receiver to receive an externally calculated user activity statistic from the external computing device.

3. The mobile apparatus of claim 2, wherein the accelera- 45 tions and the location information are transmitted to the external computing device after the user activity ends.

4. The mobile apparatus of claim 3, wherein the externally calculated user activity statistic includes a reconstruction of an event that started when the user activity was initially 50 detected and ended when the user activity ceased to be detected using the accelerations and the location information.

5. The mobile apparatus of claim 2, wherein the user activity statistic is one of a distance traveled, a route traveled, a speed of travel, a current position or a periodic human motion 55 count

6. The mobile apparatus of claim 2, wherein calculating the user activity statistic comprises:

- determining an first accuracy of the first estimation and a second accuracy of the second estimation;
- weighting the first estimation and the second estimation based on the first accuracy and the second accuracy; and
- combining the weighted first estimation and the weighted second estimation.
- 7. The mobile apparatus of claim 2, further comprising: 65 the calculating logic to verify the user activity based on the location information.

8. The mobile apparatus of claim 2, further comprising:

- The calculating logic to verify current location information based on the accelerations and past location information.
- 9. The mobile apparatus of claim 2, further comprising:
- The location processor to automatically trigger a preconfigured action If the location information indicates that a user is at a particular location.

10. The mobile apparatus of claim 1, wherein the stride length correlation model is calibrated if the first estimation and the second estimation do not match, and if an accuracy of the second estimation is high.

11. A mobile device comprising:

- an inertial sensor to receive movement data;
- a location based sensor to receive location data;
- a calculating logic to calculate a user activity statistic based on a weighted combination of a first estimate based on the movement data and a second estimate based on the location data;
- the calculating logic further to determine an first accuracy of the first estimation and a second accuracy of the second estimation, weight the first estimation and the second estimation based on the first accuracy and the second accuracy, and combine the weighted first estimation and the weighted second estimation.
- 12. The mobile device of claim 11 further comprising:
- a motion processor to identify a user activity based on the movement data;
- the motion processor to estimate a user activity statistic for the identified user activity, based on the movement data.
- 13. The mobile device of claim 11, further comprising:
- a location processor to making a second estimation of the user activity statistic based on location information obtained by a location based sensor.

14. The mobile device of claim 11, the method further comprising:

a transmitter to transmit the accelerations and the location information to an external computing device and receiving the first estimate and the second estimate the external computing device.

15. The mobile device of claim 14, wherein the accelerations and the location information are transmitted to the external computing device after the user activity ends.

16. The mobile device of claim 11, wherein an estimated user activity statistic includes a reconstruction of an event that started when the user activity was initially detected and ended when the user activity ceased to be detected using the accelerations and the location information.

17. The mobile device of claim 11, wherein the user activity statistic is one of a distance traveled, a route traveled, a speed of travel, a current position or a periodic human motion count.

18. The mobile device of claim 11, wherein calculating the second accuracy of the second estimation comprises verifying a current location information based on the accelerations and past location information.

**19**. A mobile device comprising:

- an inertial sensor to receive movement data;
- a location based sensor to receive location data;
- a calculating logic to calculate a user activity statistic based on a weighted combination of a first estimate based on the movement data and a second estimate based on the location data wherein the user activity statistic is a distance traveled; and
- a calibration logic to utilize a stride length correlation model based on the accelerations and the second estima-

15

30

45

tion, wherein the stride length correlation model is used to make the first estimation.

20. The mobile device of claim 19, further comprising:

the calculating logic further to determine an first accuracy of the first estimation and a second accuracy of the <sup>5</sup> second estimation, weight the first estimation and the second estimation based on the first accuracy and the second accuracy, and combine the weighted first estimation and the weighted second estimation.

**21**. The mobile device of claim **19**, further comprising:

wherein calculating the second accuracy of the second estimation comprises verifying a current location information based on the accelerations and past location information.

22. The mobile device of claim 19, wherein an estimated user activity statistic includes a reconstruction of an event that started when the user activity was initially detected and ended when the user activity ceased to be detected using the accelerations and the location information.

23. A mobile device comprising:

an inertial sensor to receive movement data;

a location based sensor to receive location data;

- a transmitter to transmit the movement data and the location data to an external computing device; and 25
- a user interface to provide information to a user of the mobile device based on a user activity statistic, calculated based on a weighted combination of a first estimate based on the movement data and a second estimate based on the location data;
- wherein an estimated user activity statistic includes a reconstruction of an event that started when the user activity was initially detected and ended when the user activity ceased to be detected using the accelerations and the location information.

24. The mobile device of claim 23, further comprising:

a calculating logic to calculate the user activity statistic based on the weighted combination of the first estimate based on the movement data and the second estimate 40 based on the location data.

**25**. The mobile device of claim **23**, wherein the external device calculates of the first estimate based on the movement data and the second estimate based on the location data.

- **26**. The mobile device of claim **23** further comprising: a motion processor to identify a user activity based on the movement data;
- the motion processor to estimate a user activity statistic for the identified user activity, based on the movement data.

**27**. The mobile device of claim **23**, further comprising: <sup>50</sup>

a location processor to making a second estimation of the user activity statistic based on location information obtained by a location based sensor.

**28**. The mobile device of claim **23**, wherein the accelerations and the location information are transmitted to the external computing device after the user activity ends.

**29**. The mobile device of claim **23**, wherein the user activity statistic is one of a distance traveled, a route traveled, a speed of travel, a current position or a periodic human motion count.

**30**. A mobile device comprising:

an inertial sensor to receive movement data;

a location based sensor to receive location data; and

- a user interface to provide information to a user of the mobile device based on a user activity statistic, calculated based on a weighted combination of a first estimate based on the movement data and a second estimate based on the location data;
- wherein the weighted combination is calculated by determining a first accuracy of the first estimation and a second accuracy of the second estimation, weighting the first estimation and the second estimation based on the first accuracy and the second accuracy, and combining the weighted first estimation and the weighted second estimation.

**31**. The mobile device of claim **30**, wherein calculating the second accuracy of the second estimation comprises verifying a current location information based on the accelerations and past location information.

32. The mobile device of claim 30 further comprising:

- a motion processor to identify a user activity based on the movement data;
- the motion processor to estimate a user activity statistic for the identified user activity, based on the movement data.33. The mobile device of claim 30, further comprising:
- a location processor to making a second estimation of the user activity statistic based on location information obtained by a location based sensor.

**34**. The mobile device of claim **30**, the method further comprising:

a transmitter to transmit the accelerations and the location information to an external computing device and receiving the first estimate and the second estimate the external computing device.

35. The mobile device of claim 30, wherein the accelerations and the location information are transmitted to the exter<sup>35</sup> nal computing device after the user activity ends.

**36**. The mobile device of claim **30**, wherein an estimated user activity statistic includes a reconstruction of an event that started when the user activity was initially detected and ended when the user activity ceased to be detected using the accelerations and the location information.

**37**. The mobile device of claim **30**, wherein the user activity statistic is one of a distance traveled, a route traveled, a speed of travel, a current position or a periodic human motion count.

**38**. A mobile device comprising:

- an inertial sensor to receive movement data;
- a location based sensor to receive location data;
- a transmitter to transmit the movement data and the location data to an external computing device;
- a user interface to provide information to a user of the mobile device based on a user activity statistic, calculated based on a weighted combination of a first estimate based on the movement data and a second estimate based on the location data, wherein the user activity statistic is a distance traveled; and
- a calibration logic to utilize a stride length correlation model based on the accelerations and the second estimation, wherein the stride length correlation model is used to make the first estimation.

\* \* \* \* \*